

# Ministry of Health and Sports (Myanmar) Department of Public Health Central Epidemiology Unit

(3 June 2020)

# **Situation Report - 57**


# **Coronavirus Disease 2019 (COVID-19)**

Data as reported by States and Regions by 11:30 PM MST 2 June 2020

Global Situation (WHO situation report - 134) data as of 14:30 MST 2 June 2020 Confirmed cases 6,194,533

Deaths 376,320

Case Fatality Rate 6.1 %



# **Myanmar Situation**

Total tested 29,923

cases 233

Negative 29,695

Recovered
145
62.2 % of confirmed cases

Active
82
35.1% of confirmed cases

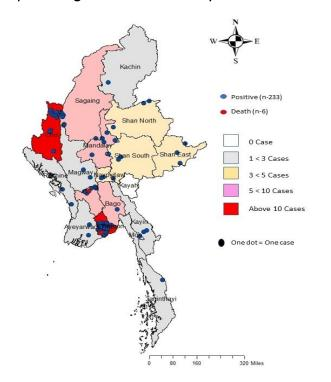
Death

6

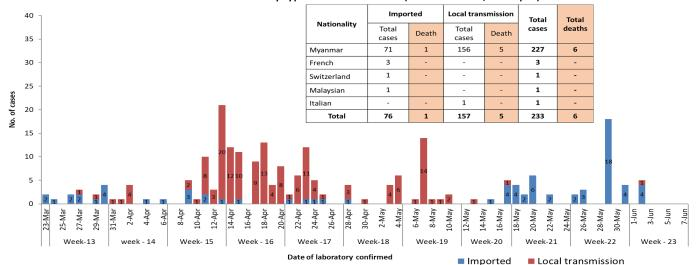
2.6% of confirmed cases

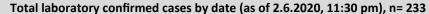
No.	State/Region	COVID –19 Confirmed case	Recovered	Deaths
1.	Yangon	183 (1 New)	110	5
2.	Chin	10 (1 New) 3		-
3.	Bago	8(1 New)	6	1
4.	Sagaing	7	7	-
5.	Shan(East)	3	3	
6.	Mandalay	3	3	-
7.	Shan(South)	3 (1 New)	2	-
8.	Shan(North)	3 (1 New)	2	
9.	Naypyitaw	2	2	-
10.	Kayin	2	2	-
11.	Magway	2	1 (1 new)	-
12.	Rakhine	2	-	-
13.	Ayeyarwaddy	2	1 (new)	
14.	Mon	1	1	-
15.	Kachin	1	1	-
16.	Thanintharyi	1	1	-
17.	Kayah	-	-	-
	Total	233 (5 new)	145 (2 new)	6

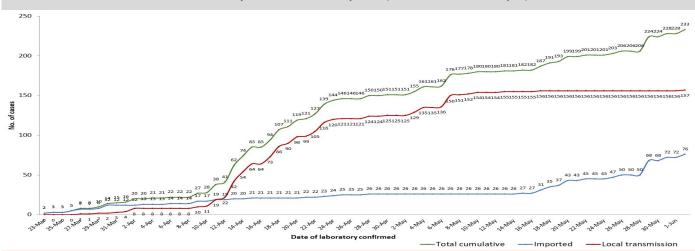
# Map showing COVID-19 laboratory confirmed cases



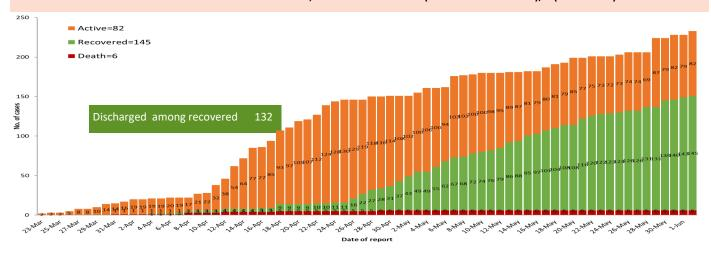
#### COVID-19 confirmed cases by types of transmissions (as of 2-6-2020,11:30 pm) n=233



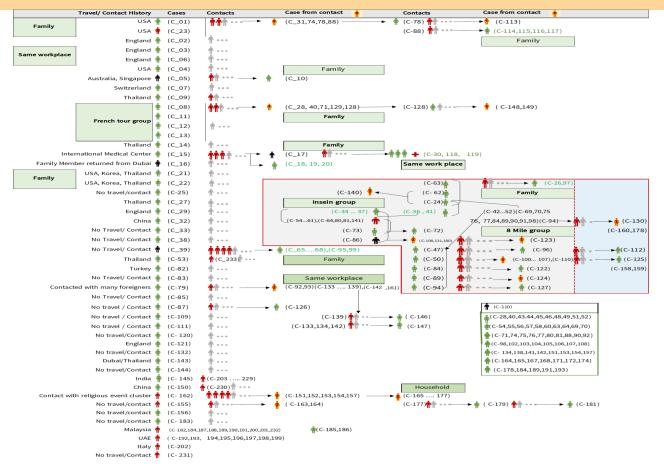




#### Cumulative Number of active confirmed cases, recovered and death (23.3.2020 - 2-6-2020), n (cumulative)=233



### Summary of COVID-19 confirmed cases (as of 2-6-2020), n (contacts)= 4,767



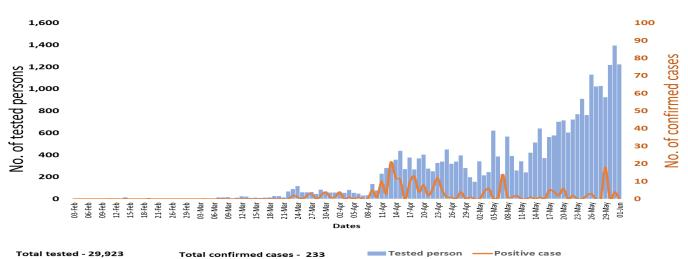
Summary of current situation							
Туре	<b>New</b> (31.5.2020-2.6.2020)	<b>Total</b> (on 2.6.2020)					
Suspected and Person Under Investigation (PUI)	42	276					
Hospital Quarantine	8	114					
Facility Quarantine	2,441	49,493					

Person under Investigation (PUI) by State/Region hospitals (31.1.2020 - 2.6.2020) n= 5,064

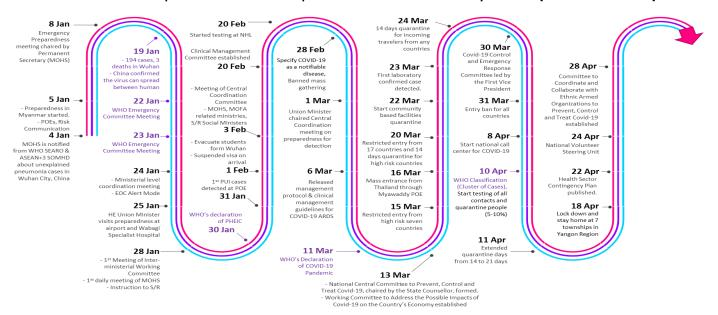
No. of Facility Quarantine sites and Quarantined people on 2.6.2020

No.	State/Region	PUI	No.	No. State/Region	No. of facilities	Total no. of
1.	Yangon	2,637				quarantine people
2.	Mandalay	906	1.	Magway	2,866	10,861
3.	Bago	187	2.	Kachin	696	5,165
4.	Kayin	176	3.	Bago	514	5049
5.	Shan (N)	171	4.	Sagaing	1856	4909
6.	Tanintharyi	168	5.	Mandalay	636	4355
7.	Shan (S)	166	6.	Rakhine	684	3289
8.	Mon	105	7.	Ayeyarwaddy	865	2864
9	Rakhine	99	8.	Yangon	68	2572
10.	Shan (E)	88	9	Kayin	328	2264
11.	Ayeyarwaddy	74	10.	Shan North	429	2149
12.	Magway	74	11.	Mon	23	1424
13.	Sagaing	60	12.	Shan S	139	1388
14.	Kayah	54	13.	Naypyitaw	19	1233
15.	Chin	50	14.	Tanintharyi	189	1057
16.	Naypyitaw	27	15. 16.	Shan East Chin	11 45	405 312
17.	Kachin	22	17.	Kayah	18	197
17.						
Total		5,064	Total		9,386	49,493

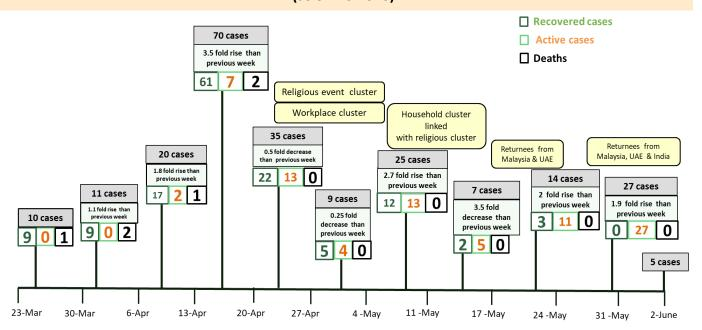
COVID-19 confirmed cases among tested by date (as of 2.6.2020)



# Timeline of Preparedness and Response to COVID-19 in Myanmar (as of 3.6.2020)



# Summary of new confirmed cases detection after first two cases (as of 2.6.2020)



- Confirmed cases were detected as peak in the 4th week after first confirmed cases due to religious event cluster.
- Confirmed cases were decreased but still raised than the first 3 weeks due to religious event cluster and workplace cluster.
- There was an increased in numbers of cases in the 7th week after the first two cases due to household cluster linked with religious cluster.
- Confirmed cases were detected by nearly two fold rise in the 9th and 10th weeks after first two cases because of returnees coming back by relief flights.