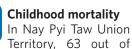


87.7% of all household's main source of drinking

water is classified as an improved water source. At the Union level the figure is lower at 69.5%.



1,000 infants die before their first birthday (Infant Mortality Rate IMR), which is slightly higher than the Union level IMR of 62.

53

60

62

60

65 89 57

63

62

44

87

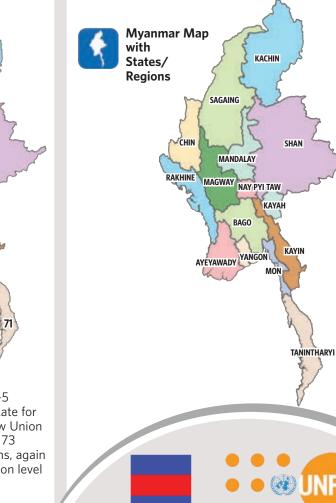
 \bigcirc



Housing amenities

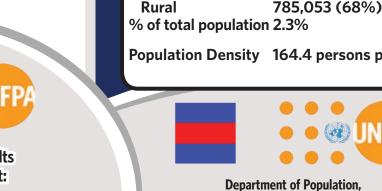
42.6% of households use electricity as their main source of energy for lighting; there are wide disparities between State/Region and urban and rural areas. At the Union level it is 32.4%.

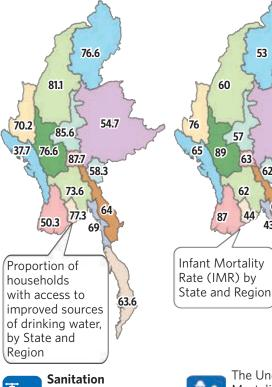
53.8% of households use firewood as their main source of energy for cooking. At the Union level it is 69.2%.



A Changing Population:		
Nay Pyi Taw Union Territory Figures at a Glance		
		ay 2015
Nay Pyi Taw Union Territory Figures at a Glance		
	Population (March 2 Total Male Female Sex ratio Urban Rural % of total populatior	1,160,242 565,155 (48.7%) 595,087 (51.3%) 95 males per 100 females 375,189 (32%) 785,053 (68%) 12.3%
	Population Density	164.4 persons per Km ²

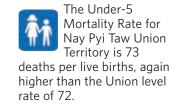
2014 Myanmar Population and Housing Census







households have toilets that are classified as improved sanitation facilities. At the Union level the figure is lower at 74.3%.



Life expectancy



A person in Nay Pyi Taw Union Territory lives on average until the age of 66.6 years; the Union level life expectancy is 66.8 years.



The Main Census Results can be downloaded at: www.dop.gov.mm or http://myanmar.unfpa.org/census

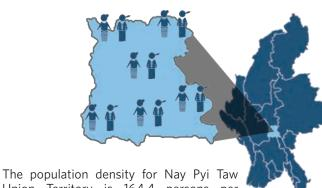
Ministry of Immigration and Population with technical support from UNFPA

The population of Nay Pyi Taw Union Territory



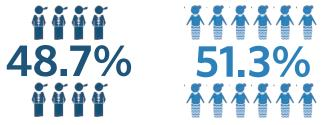
Nay Pyi Taw Union Territory was created in 2006; it was formerly part of Mandalay Region, hence its absence in previous censuses. In 2014, the population was 1,160,242. The population of Nay Pyi Taw Union Territory is among the lowest in the country. It ranks thirteenth in population size when compared with other States/Regions in the country.

Population density



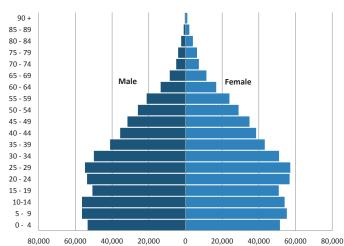
Union Territory is 164.4 persons per Km² more than double the Union level population density of 76 persons per Km². It is the fifth most densely populated State/ Region in the country.

Population composition



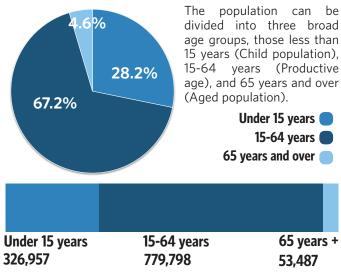
48.7% of the population are male and 51.3% are female.

Population Pyramid of Nay Pyi Taw Union Territory, 2014



The population pyramid for Nay Pyi Taw Union Territory in 2014 displays a near-stationary type of population structure with almost equal proportions of age groups below 30 years (except older age groups). The Nay Pyi Taw pyramid shows a large proportion of population in the economically active age groups (15 - 64), with most of it concentrated between the ages of 15 - 39.

Proportion of broad age groups in the total population



Dependency Ratio

In Nay Pyi Taw Union Territory the Total Dependency Ratio was 48.8 in 2014. The dependency ratio measures the pressure on the productive population. The Total Dependency Ratio at the Union Level was 52.5 in 2014.



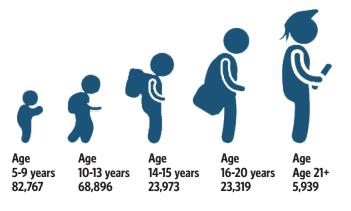
Literacy

Out of 758,394 people aged fifteen years and over, 716,067 reported that they were able to read and write. The literacy rate for Nay Pyi Taw Union Territory is 94.4%, higher than the Union literacy rate of 89.5%. Literacy rates are higher for males (98%) than females (91.4%).

School attendance



Out of a population of 970,964 persons aged 5 years and over living in conventional households, 204,894 are currently attending school.





Labour force participation rate

69.8% of all people who are of working age (15-64) were in the labour force. The proportion of males in the labour force is higher (87.1%) than females (53.7%).

Housing conditions



75.9% of households in Nay Pyi Taw own their house; the Union Level figure is 85.5%.